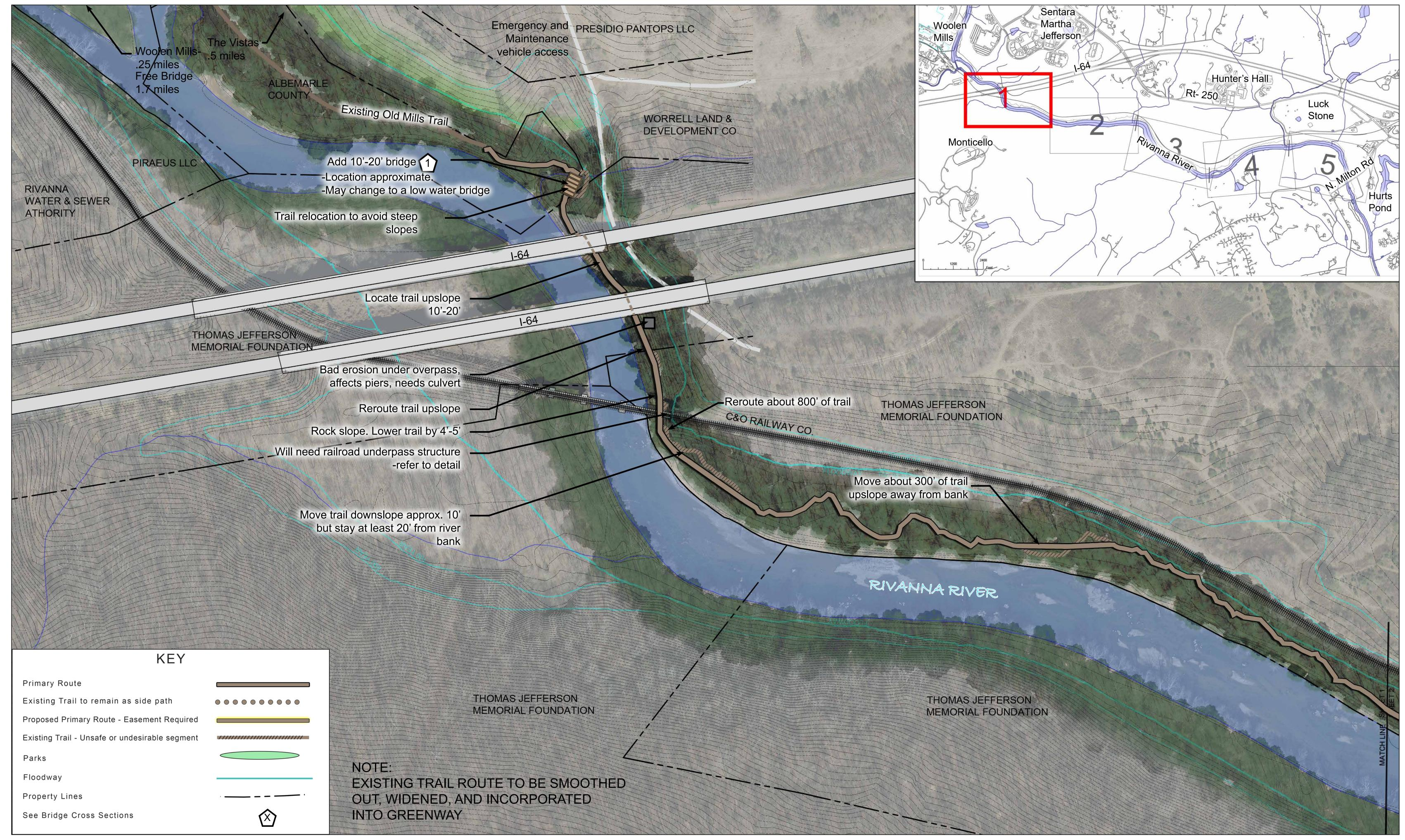


OLD MILLS TRAIL FEASIBILITY

Proposed Improvements

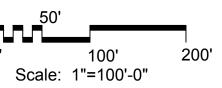
Albemarle County, Virginia
June, 2020

LPDA

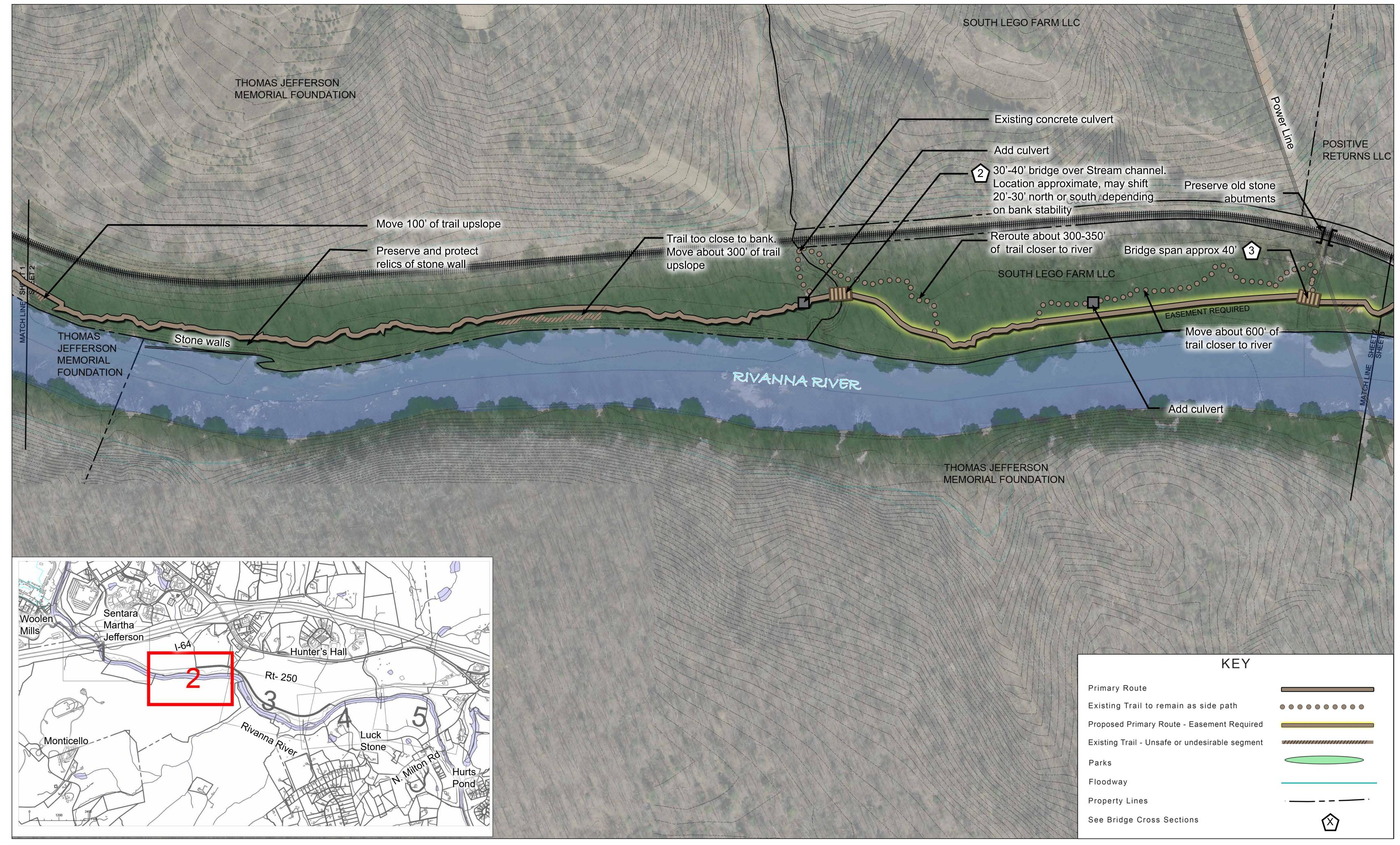




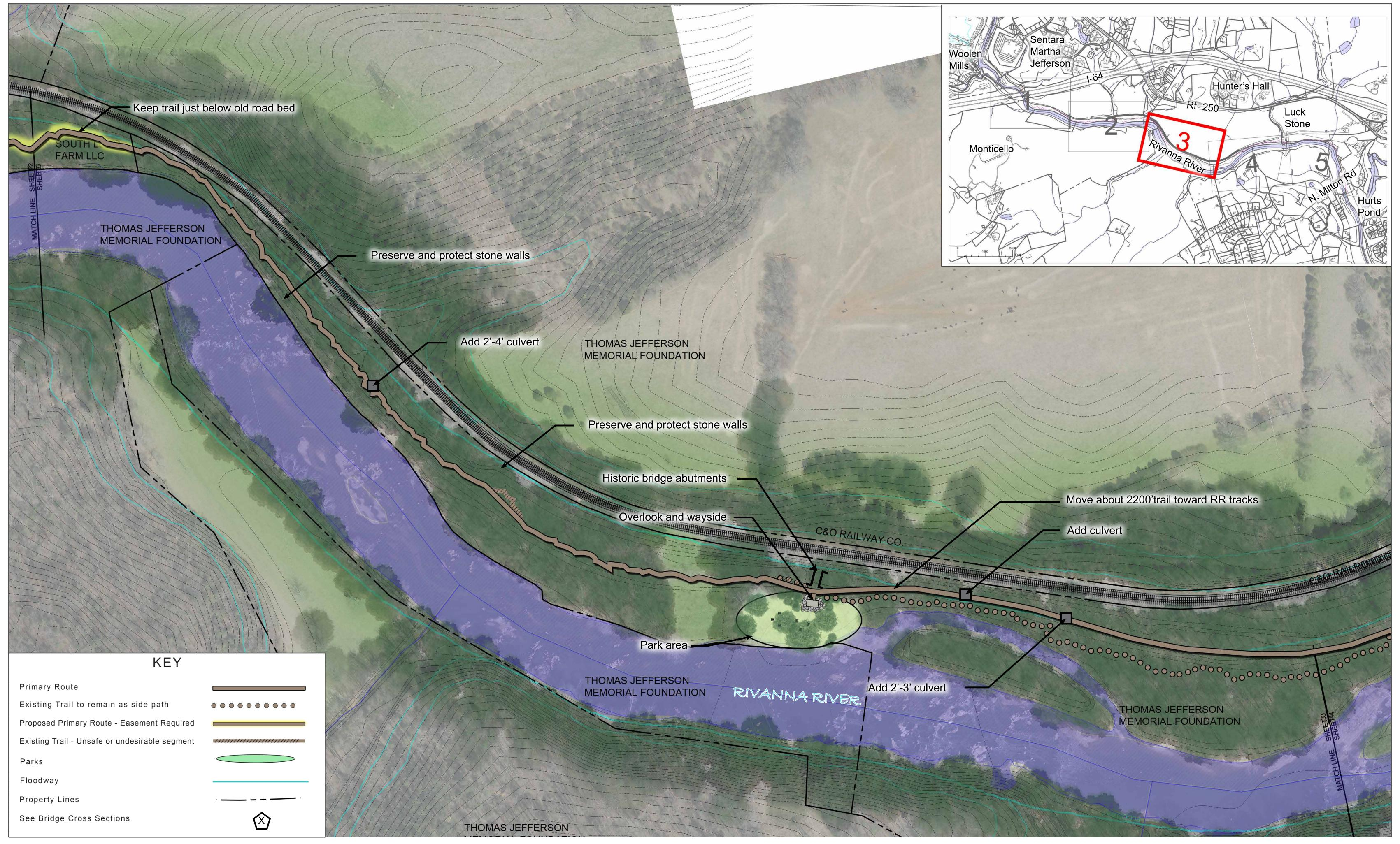






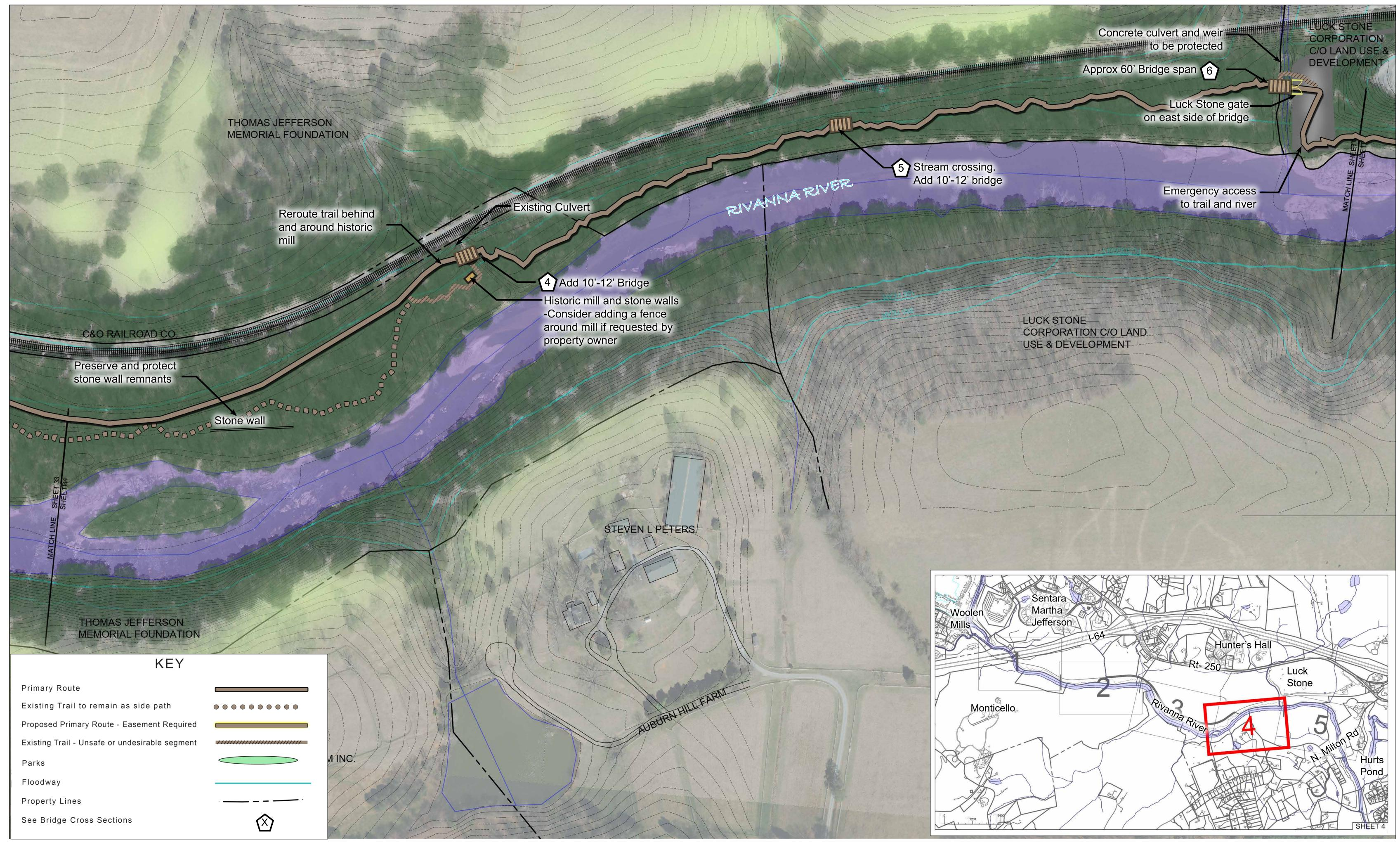






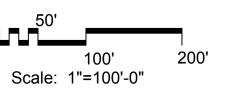


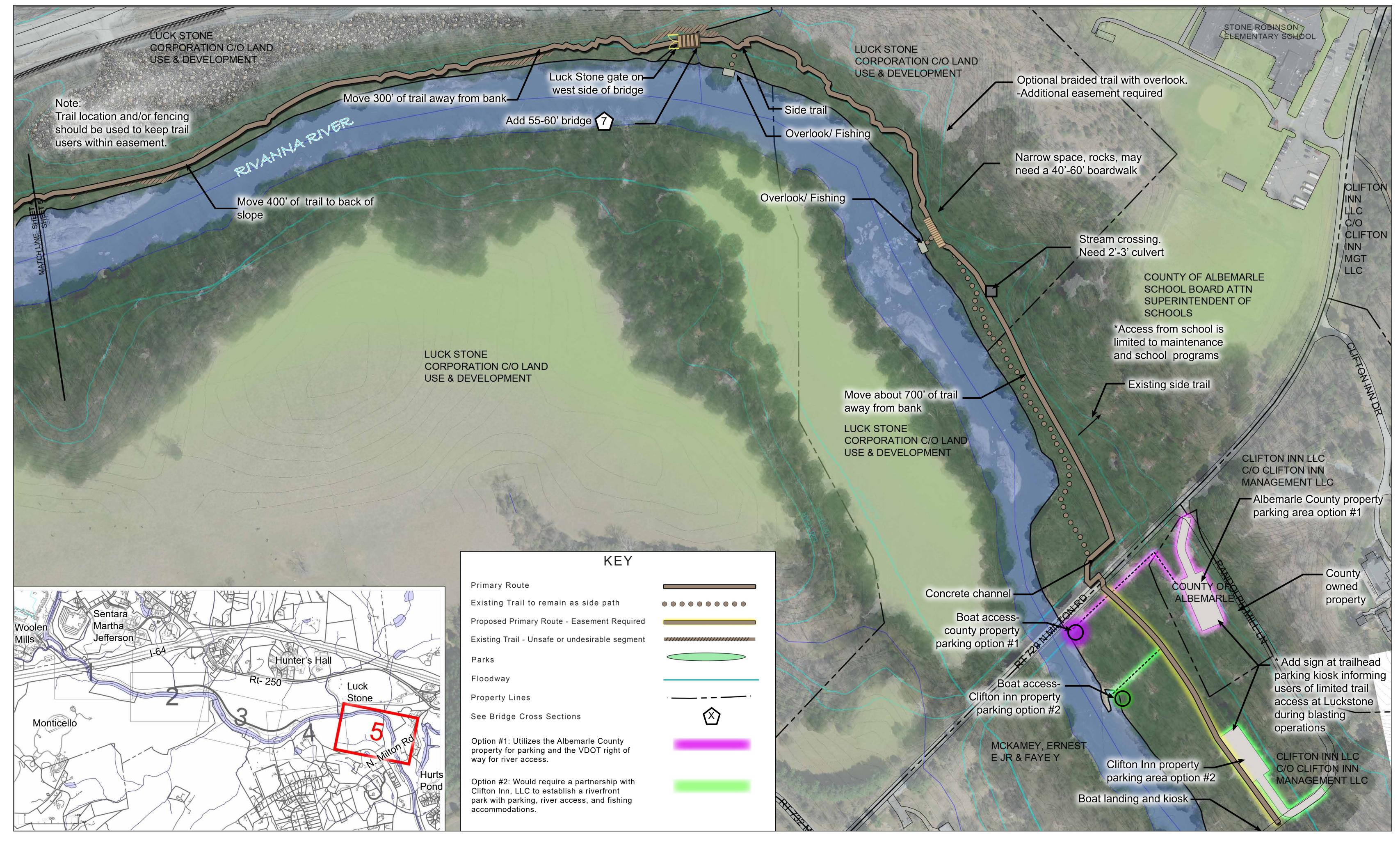








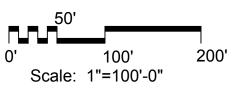








June, 2020



304




Example of crushed stone path



Example of culvert



Example of 10-20' narrow pedestrian bridge



Example of 30-60' pedestrian bridge




Example of small canoe/kayak boat launch



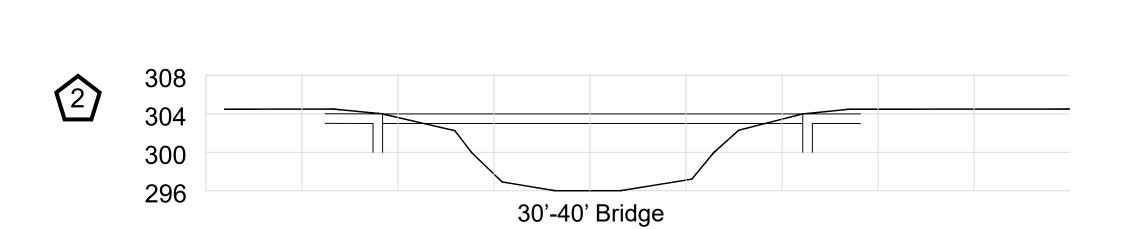
Example of water access location



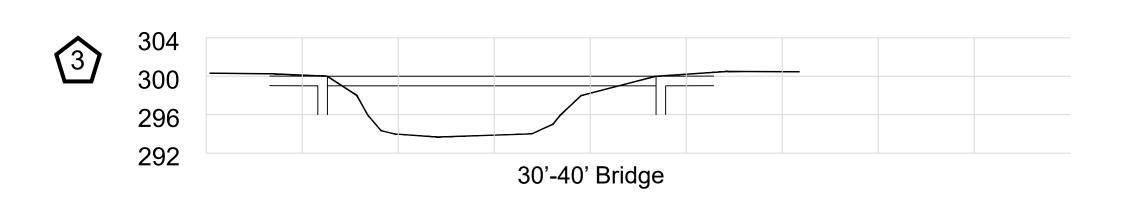
Example of elevated pedestrian boardwalk

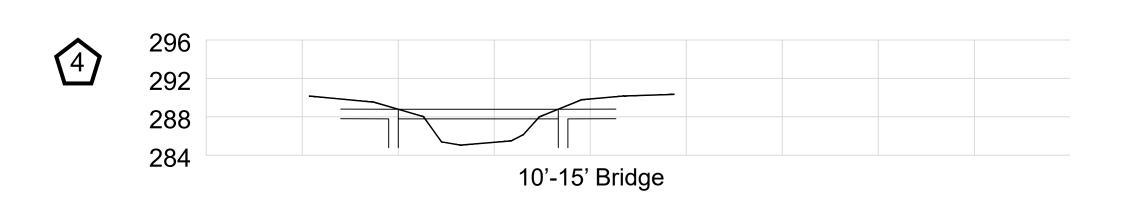


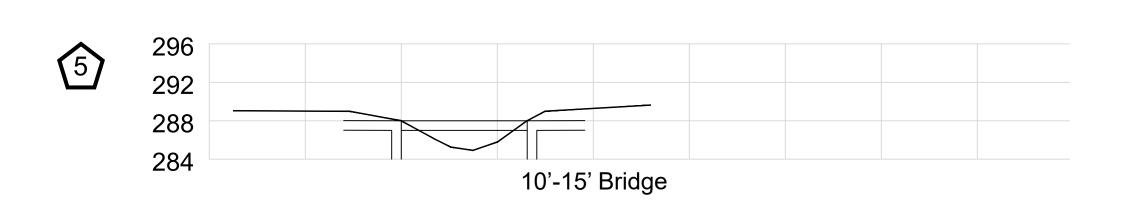
Example of elevated pedestrian boardwalk

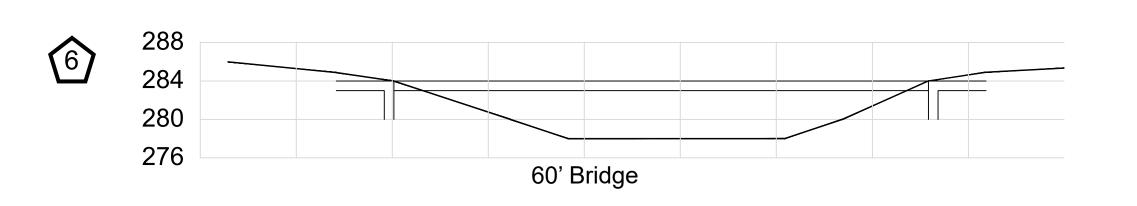


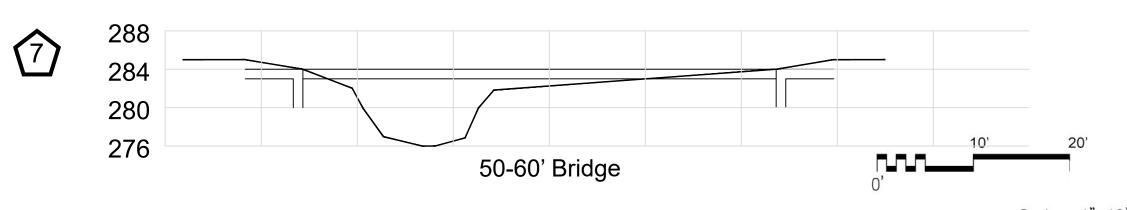
10'-20' Bridge

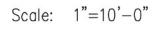














1. DRAWING AND DETAILS ARE FOR REFERENCE ONLY AND HAVE NOT BEEN REVIEWED OR APPROVED FOR STRUCTURAL STABILITY. CONTRACTOR MUST PROVIDE SHOP DRAWINGS SEALED BY A STRUCTURAL ENGINEER LICENSED IN THE STATE OF VIRGINIA FOR OWNER AND LANDSCAPE ARCHITECT REVIEW. NO PART OF THIS STRUCTURE SHALL BE CONSTRUCTED UNTIL SHOP DRAWINGS ARE SUBMITTED AND APPROVED BY OWNER AND LANDSCAPE ARCHITECT.

2. CONTRACTOR AND STRUCTURAL ENGINEER ARE RESPONSIBLE FOR VERIFYING SOIL CONDITIONS AND BEARING CAPACITIES FOR SHELTER AND SHELTER FOOTINGS. STRUCTURAL ENGINEER SHALL PREPARE APPROPRIATE FOOTING DESIGN BASED ON EXISTING OR IMPROVED SOIL CONDITIONS.

3. STANDING SEAM METAL ROOF TO HAVE MIN. 0.032 IN. THICK METAL ROOF PANELS W/ MIN. 1-7/8" SEAM HT. ROOF PANELS MUST BE RATED CLASS IV UL 2218 IMPACT RESISTANT. COLOR TO BE SELECTED BY OWNER FROM FULL RANGE OF MFR. COLORS.

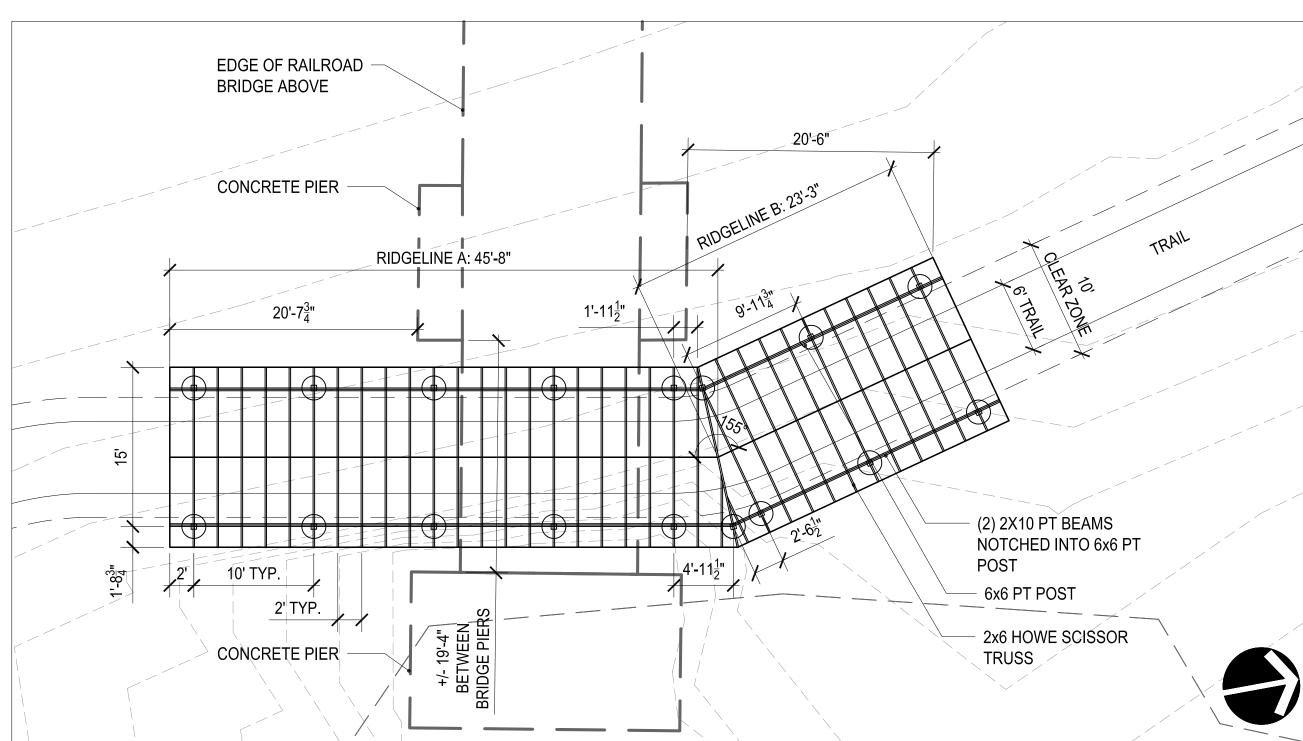
4. ALL HARDWARE IN CONTACT WITH PRESSURE TREATED WOOD SHALL BE HOT-DIPPED GALVANIZED OR STAINLESS STEEL.

5. OPTION EXISTS TO USE MICROLLAM BEAMS IN PLACE OF PT WOOD BEAMS.

6. PLYWOOD SHALL BE APA RATED SHEATHING EXTERIOR (C-C EXTERIOR UNDER PS 1).

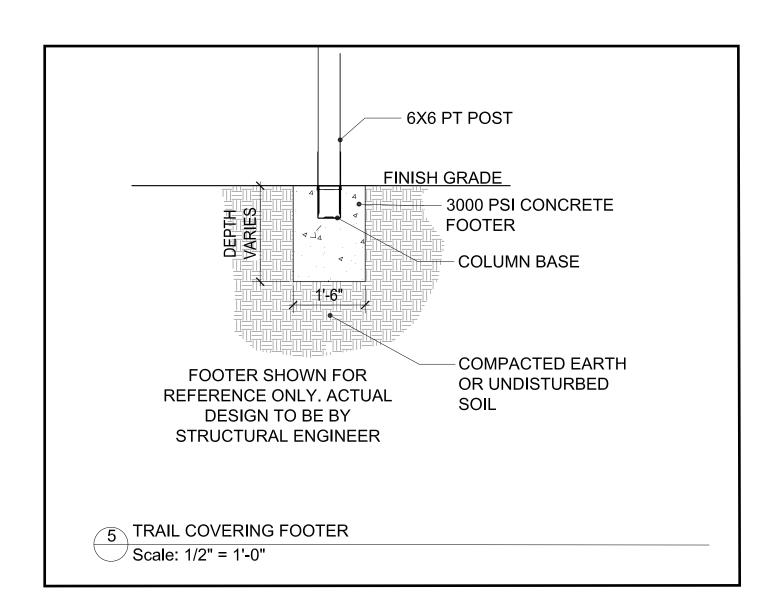
7. TIES AND STRAPS SHALL BE MANUFACTURED BY USP, SIMPSON STRONG TIE, OR EQUAL.

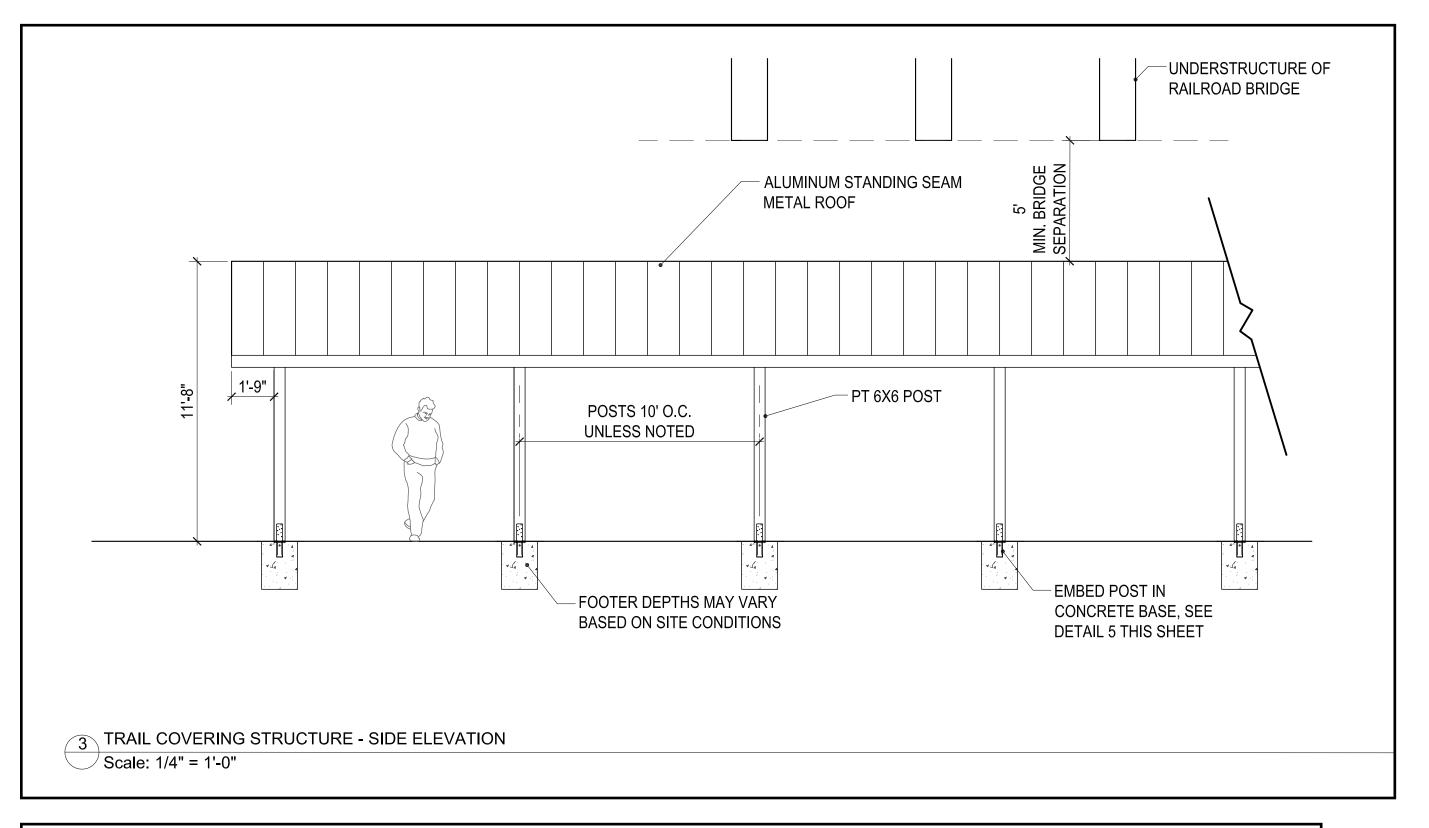
8. STRUCTURAL ENGINEER MAY IMPROVE UPON THESE SPECIFICATIONS AND ITEMS SHOWN IN DETAILS BUT SHALL NOT USE MATERIALS OR METHODS OF LESSER QUALITY.

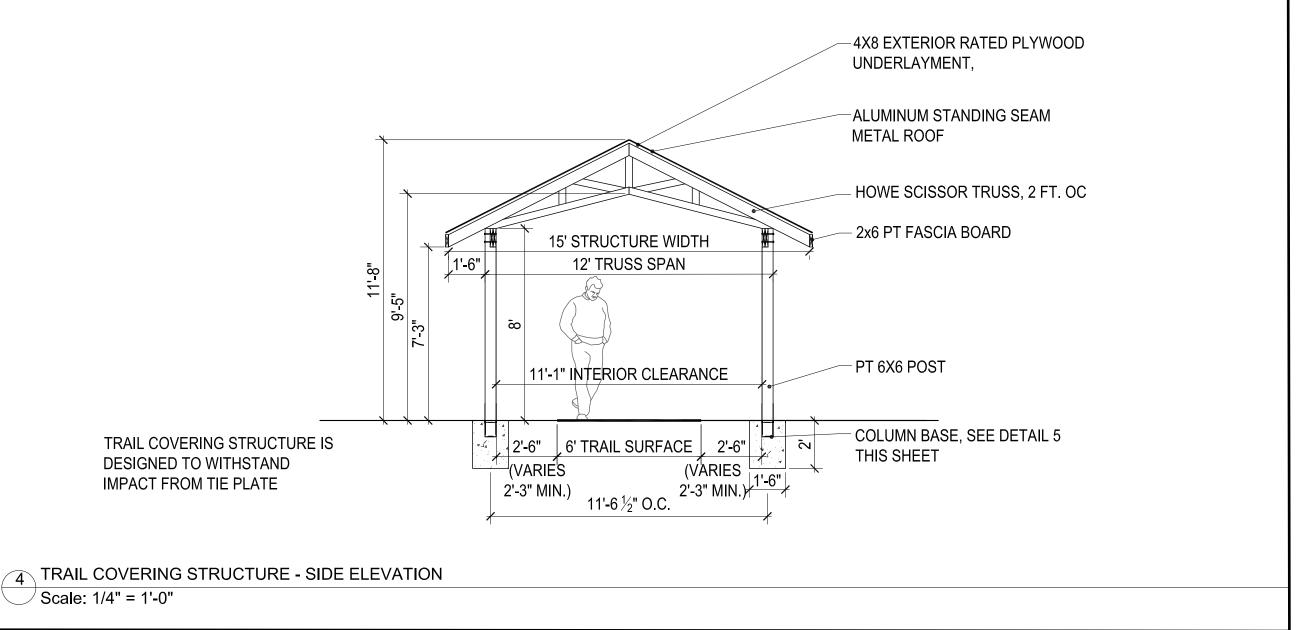


2 TRAIL COVERING STRUCTURE AT SOUTH RAILROAD CROSSING

Scale: 1/8" = 1'-0"

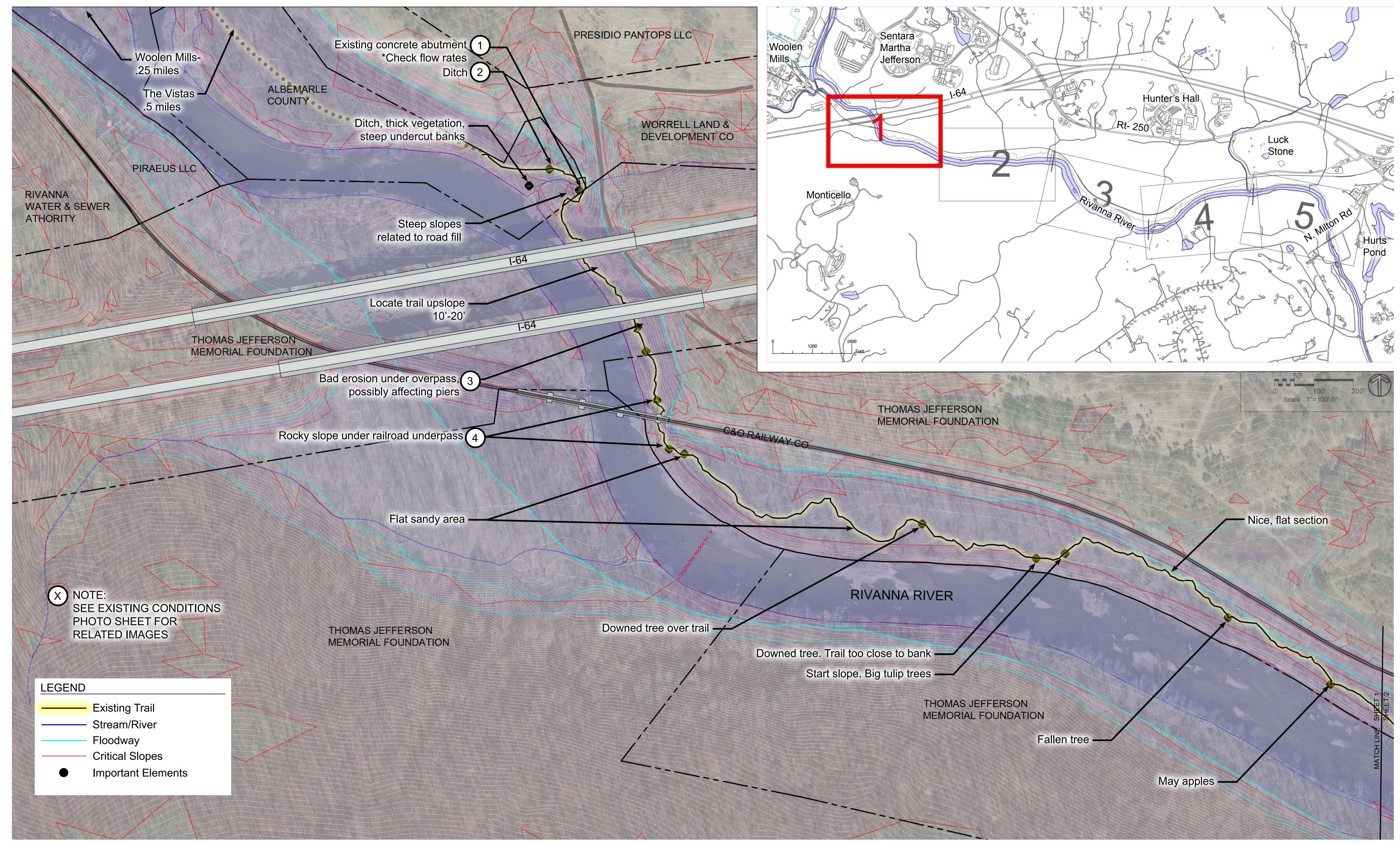






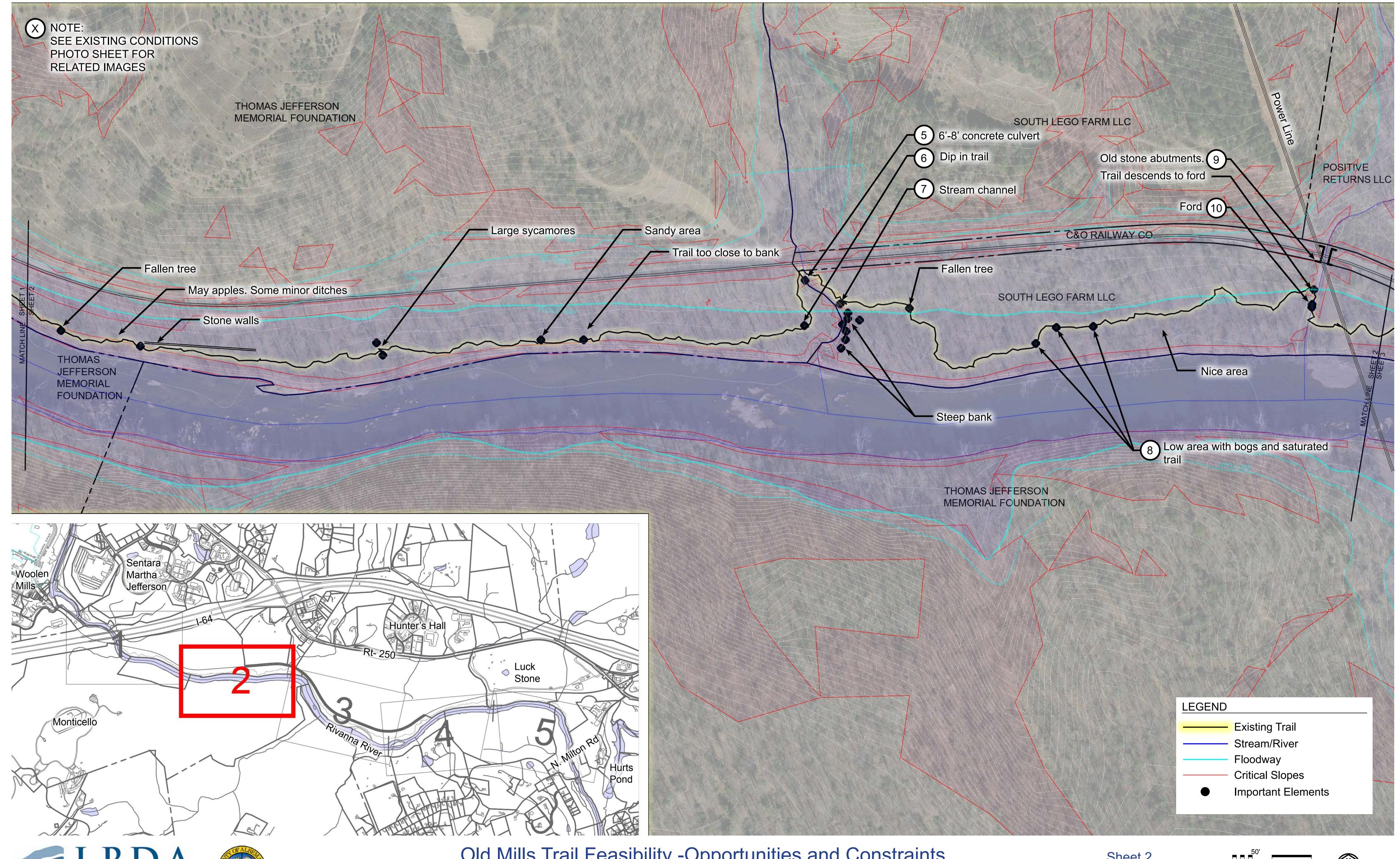






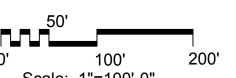


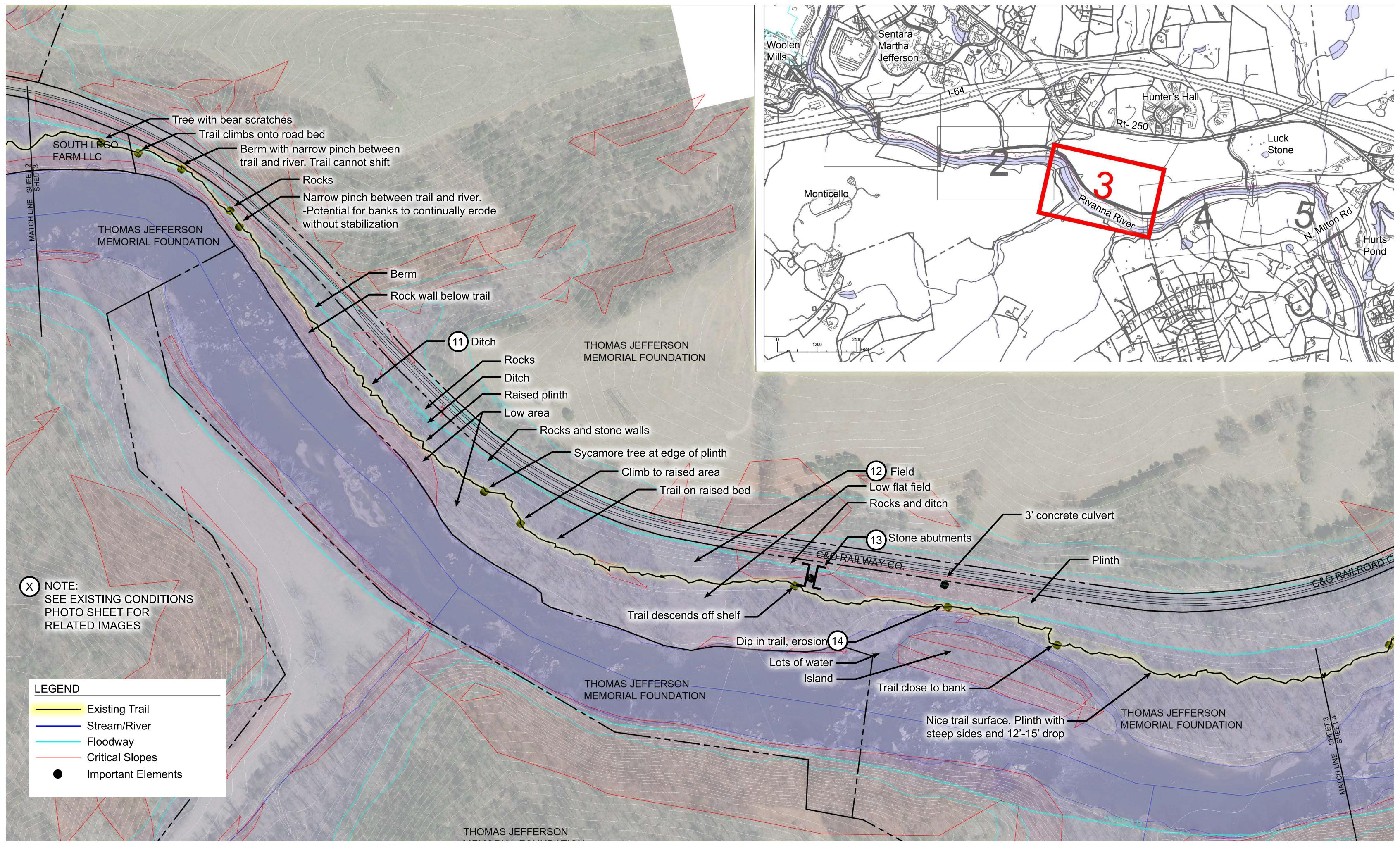




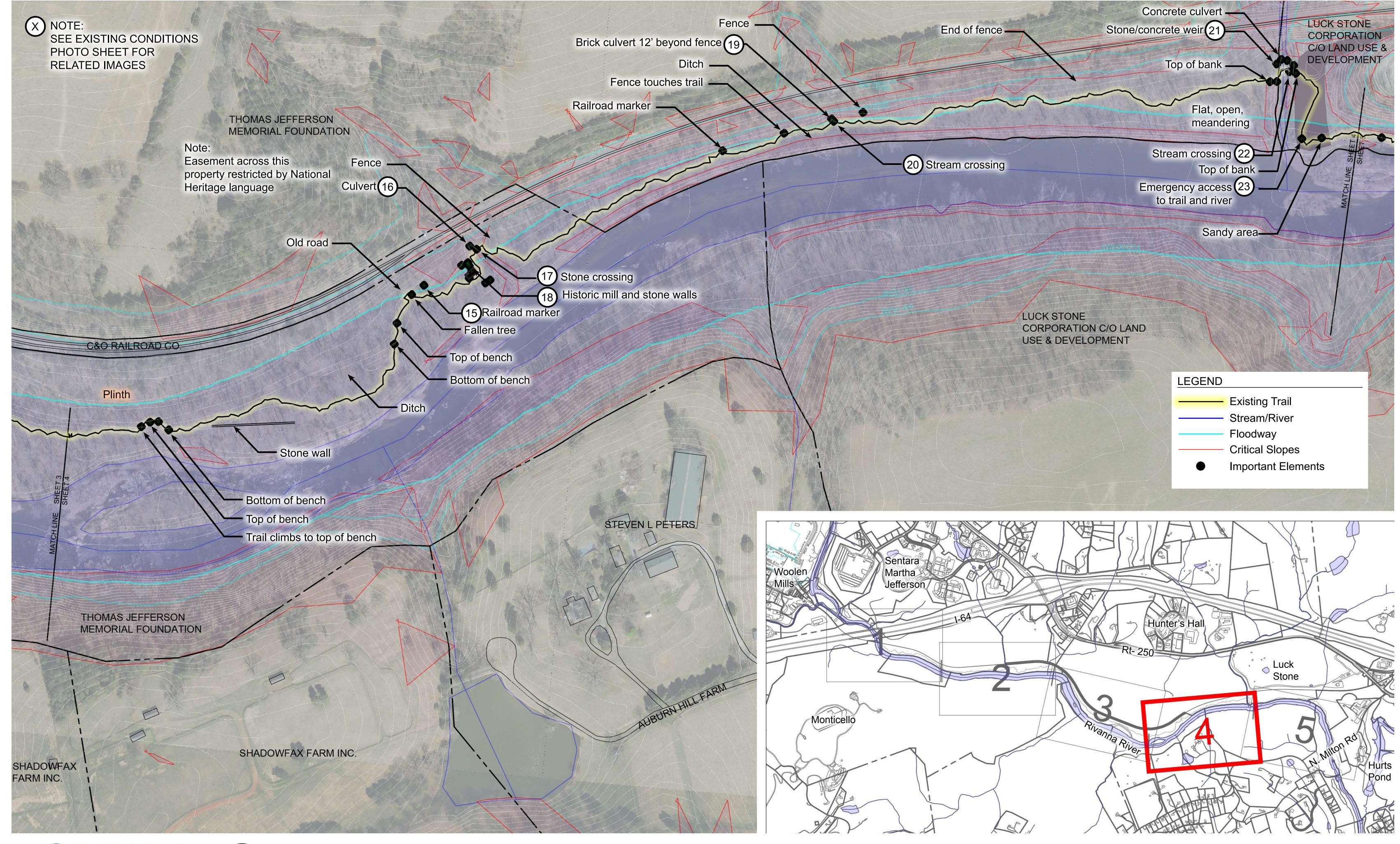


September, 2019



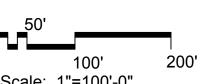


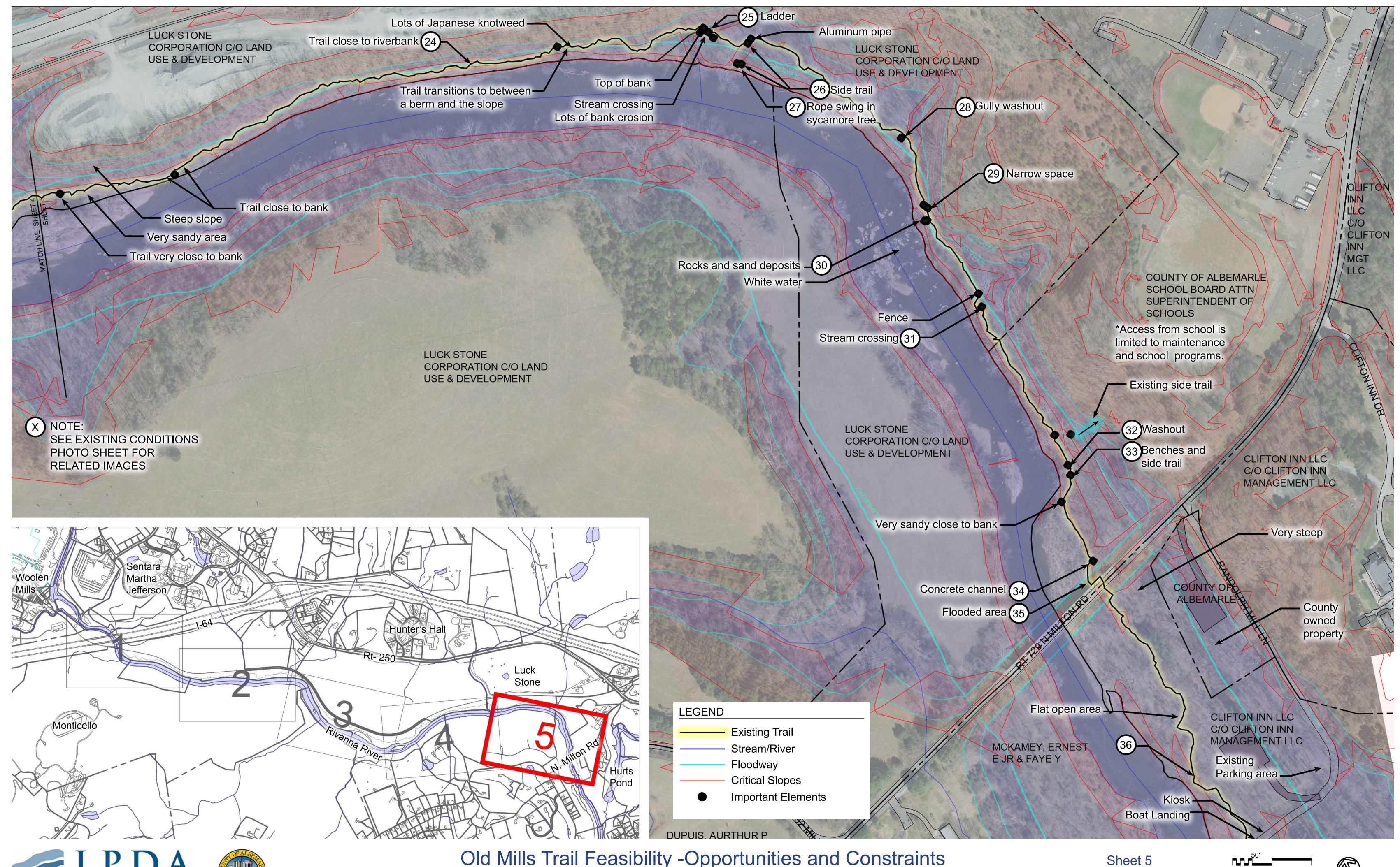






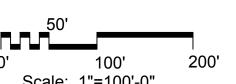








September, 2019











Old Mills Trail Feasibility - Existing Conditions-Photos

Albemarle County , Virginia

Old Mills Trail Extension

Albemarle County, VA

Estimate of Probable Cost (Concept-level)

Prepared by: Land Planning & Design Associates, Inc.

Total Trail Length: 19,950 LF (3.78 miles)

ITEM	COMMENTS	QTY.	UNIT	UNIT PRICE	TOTAL		_
Sitework & Mobilization							
Mobilization & Permits		1	LS	\$75,000.00	\$	75,000.00	- 7.5% of project cost
Testing & Inspections		1	LS	\$10,000.00		10,000.00	• •
Clearing and Grubbing		3.75	AC	\$5,000.00	\$	18,750.00	
Earthwork	Excavation and grading	12,000	CY	\$25.00	\$	300,000.00	
Rock Excavation			CY	\$30.00	\$	-	
Erosion & Sediment Control	Silt fence, etc.	1	LS	\$100,000.00	\$	100,000.00	19,950 LF silt fence (\$5/LF)
Stormwater Mitigation	VDOT/DEQ/Federal review and bioretention, etc.	1	LS		\$	-	_
				Sub total	\$	503,750.00	
Hardscape							
#10 Crushed Stone Surface (6 ft wide trail)	2 in. depth of No. 10 stone	1,110	TON	\$80.00	\$	88,800.00	740 cu. yds of stone
Base Material (6 ft. wide)	6 in. depth VDOT 21-A base material	3,330	TON	\$60.00	\$		2220 cu. yds of stone
Bridges (easy const. access)	includes bridge materials and abutments	80	LF	\$750.00	\$	60,000.00	•
Bridges (difficult const. access)	includes bridge materials and abutments	180	LF	\$900.00	\$	162,000.00	20% mark up for access
RR Underpass Shelter		1	EA	\$30,000.00	\$	30,000.00	970 sf at \$30/sf
Handrail			LF	\$40.00	\$	-	
24" Culvert		30	LF	\$150.00	\$	4,500.00	
Culvert Extension			LF	\$300.00	\$	-	
Rip Rap at Culverts			TON	\$40.00	\$	-	
Boardwalk		80	LF	\$600.00	\$	48,000.00	
Boat Landing		1	LS	\$50,000.00	\$	50,000.00	
Overlook Area		2	LS	\$10,000.00	\$	20,000.00	Milton and mid-way
Kiosk		1	LS	\$2,500.00	\$	2,500.00	_
				Sub total	\$	665,600.00	
Furnishings							_
MUTCD Pedestrian Signage	Pedestrian crosswalk signs, warning, etc.		EA	\$400.00	\$	-	_
				Sub total	\$	-	
Landscape							_
Permanent Seed Mix	Seed disturbed earth	90,000	SF	\$0.25	\$	22,500.00	seed, soil admendments and fine grading
				Sub total	\$	22,500.00	
				Subtotal	\$	1,191,850.00	
				15% Contingency	\$	178,777.50	
				TOTAL	\$	1,370,627.50	

10/21/2019