

ZONING MAP AMENDMENT APPLICATION PLAN

999 RIO ROAD

TMP 61-154B

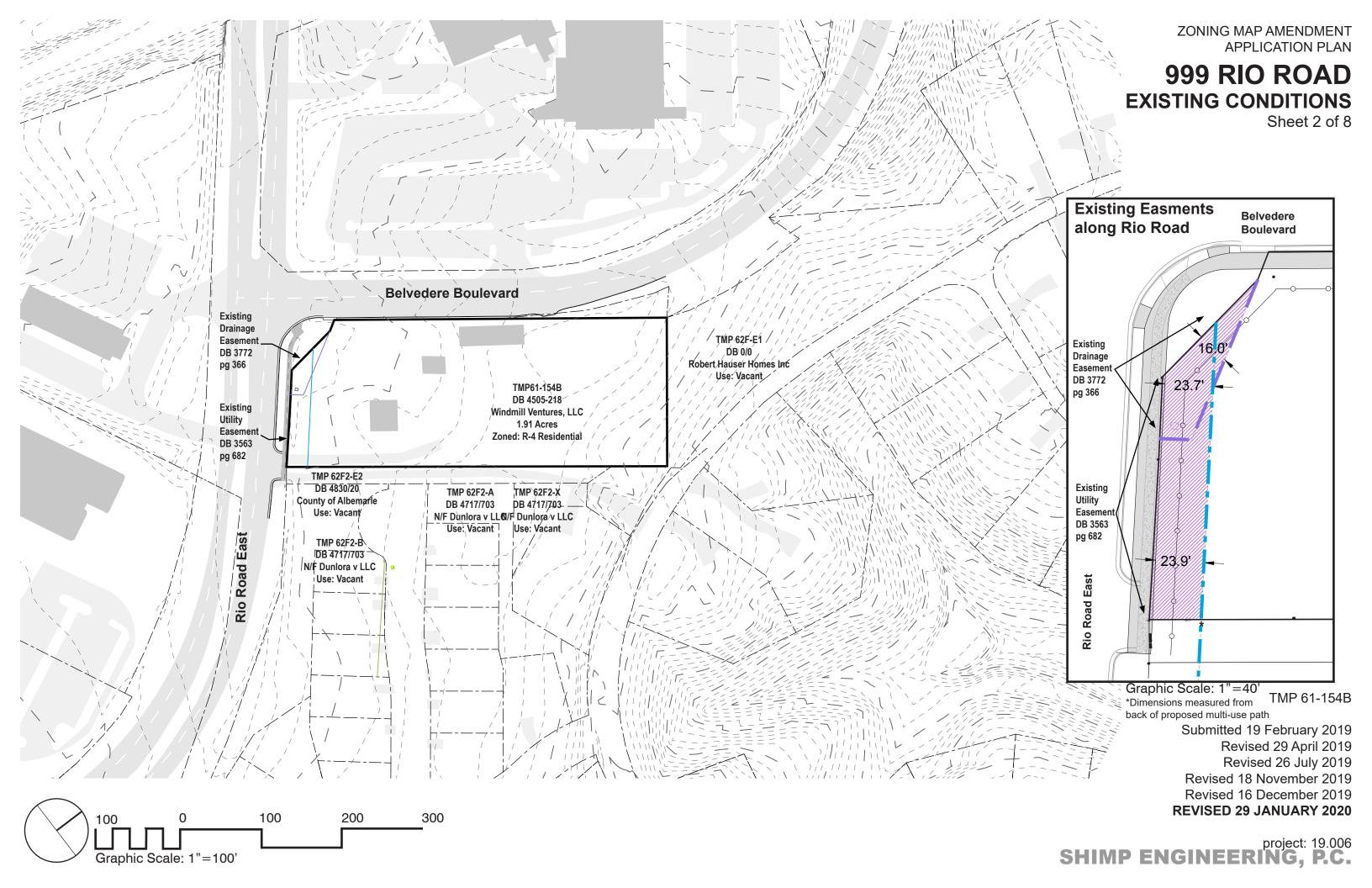
Submitted 19 February 2019 Revised 29 April 2019 Revised 26 June 2019 Revised 18 November 2019 Revised 16 December 2019 **REVISED 29 JANUARY 2020**

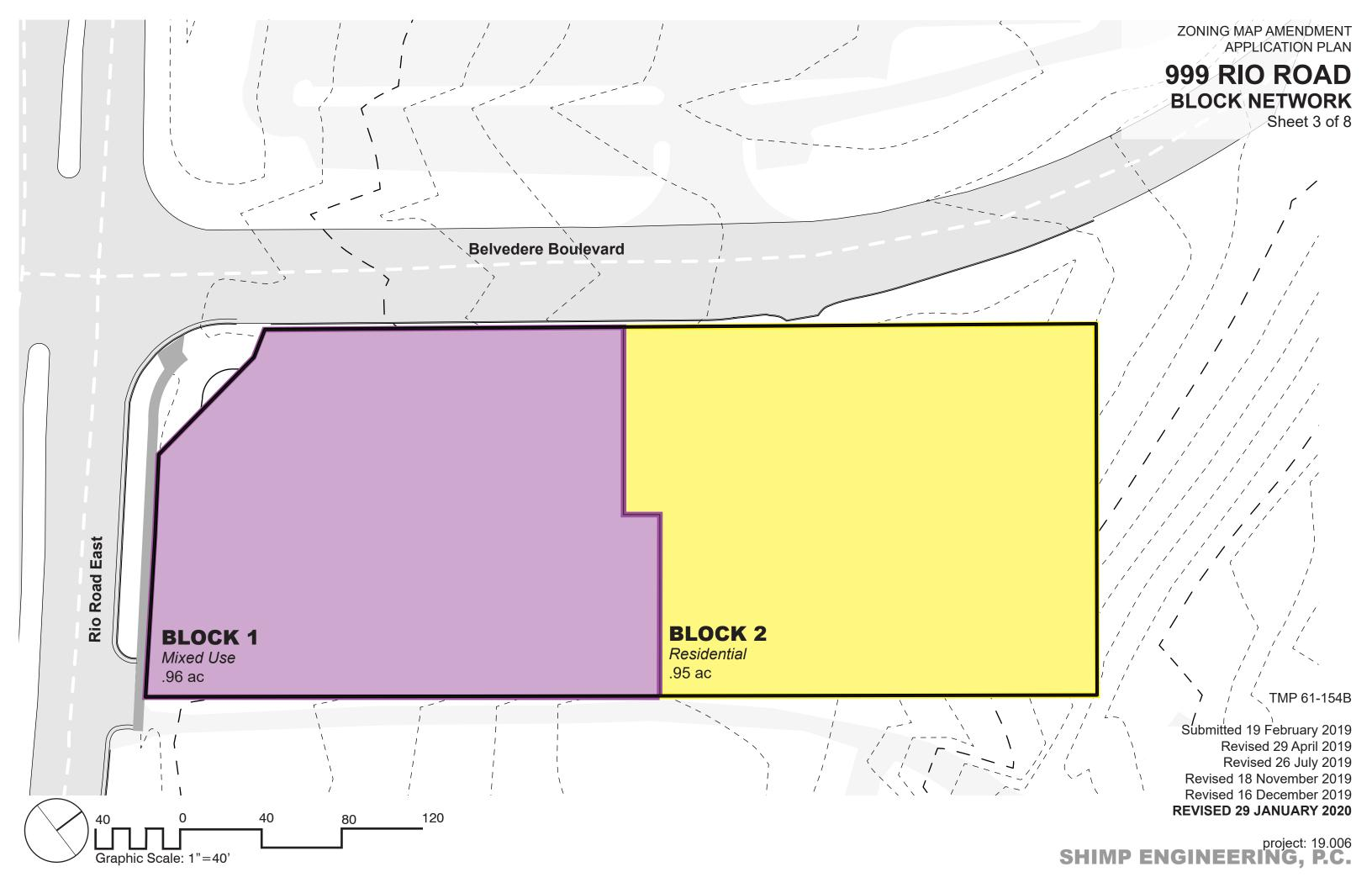
Context Map Sheet 1 of 8

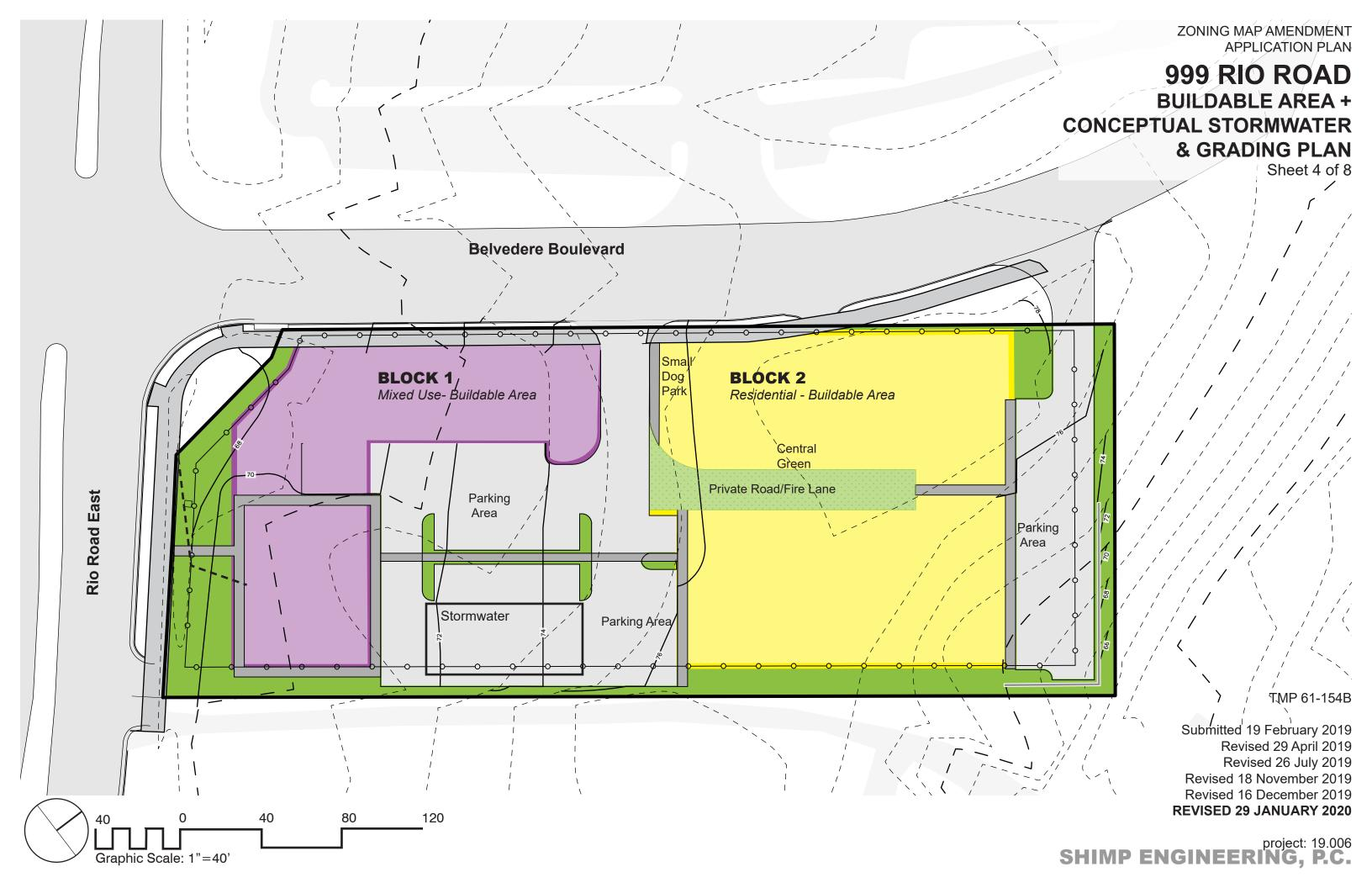
project number: 19.006

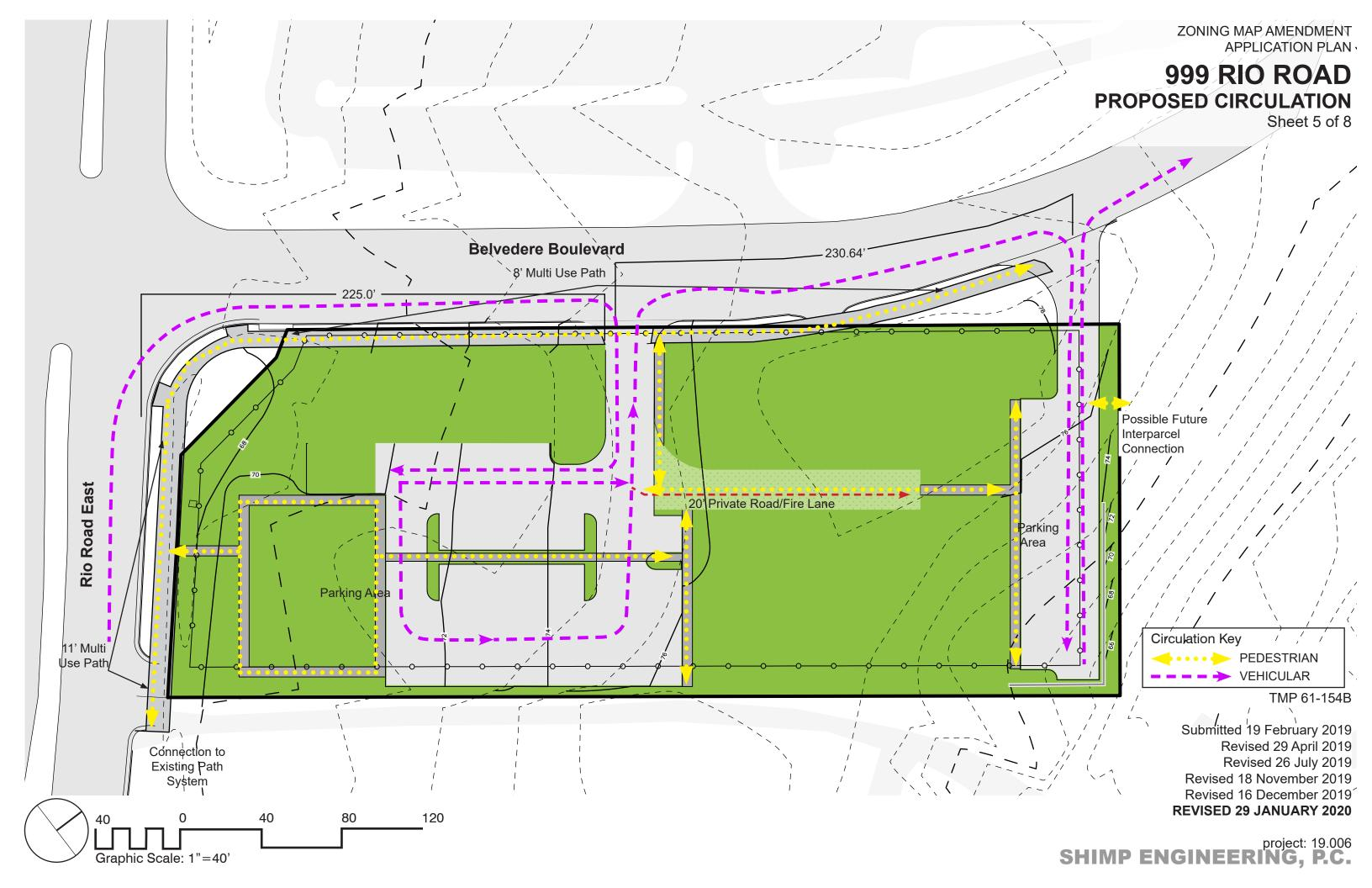
INDEX OF SHEETS

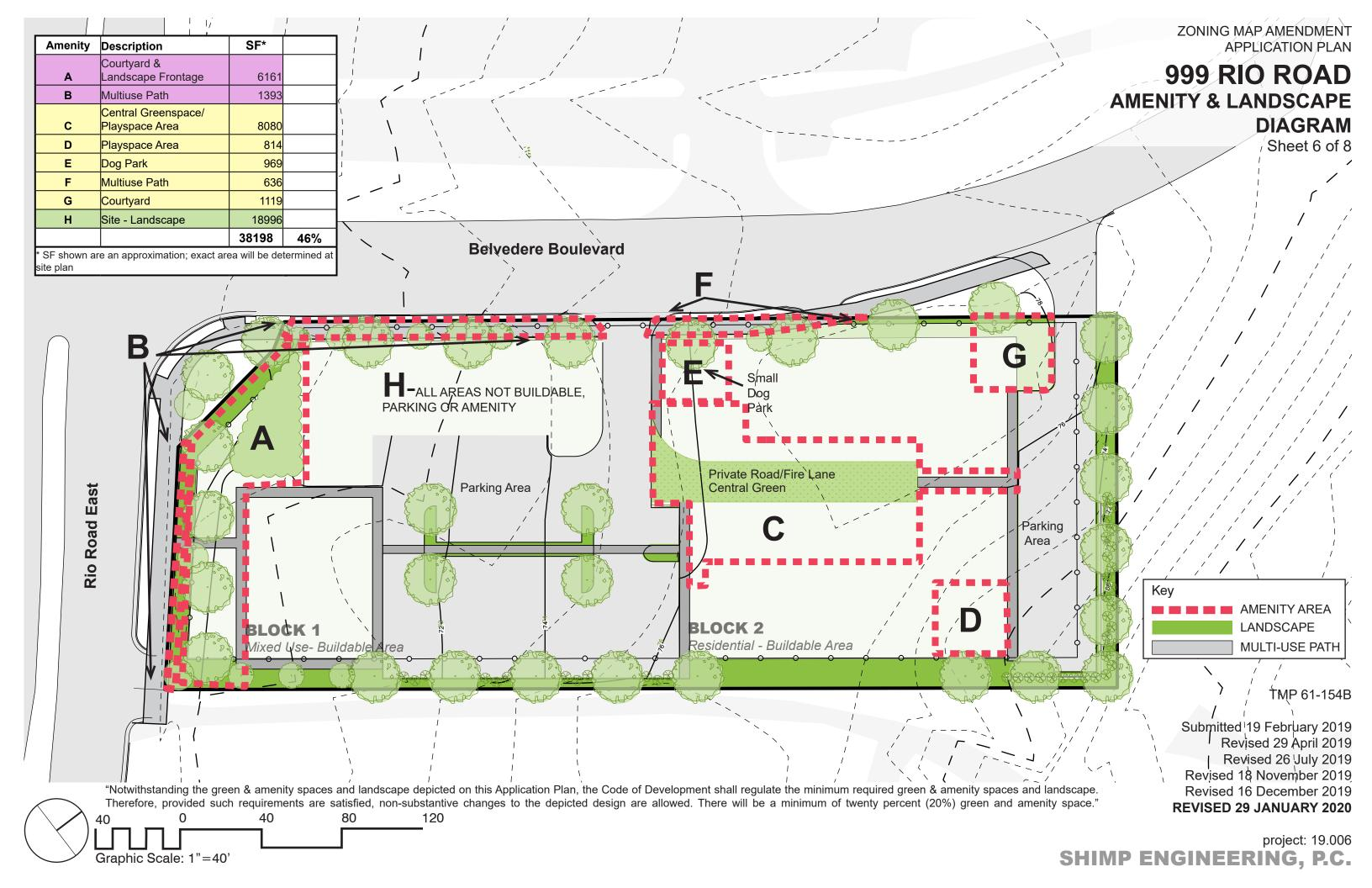
- 1 Cover & Context Map
- 2 Existing Conditions
- 3 Block Network
- 4 Buildable Area + Conceptual Stormwater & Grading Plan
- 5 Proposed Circulation
- 6 Amenity & Landscape Diagram
- 7 Conceptual Street Section -Rio Road
- 8 Conceptual Street Section -Belvedere Boulevard







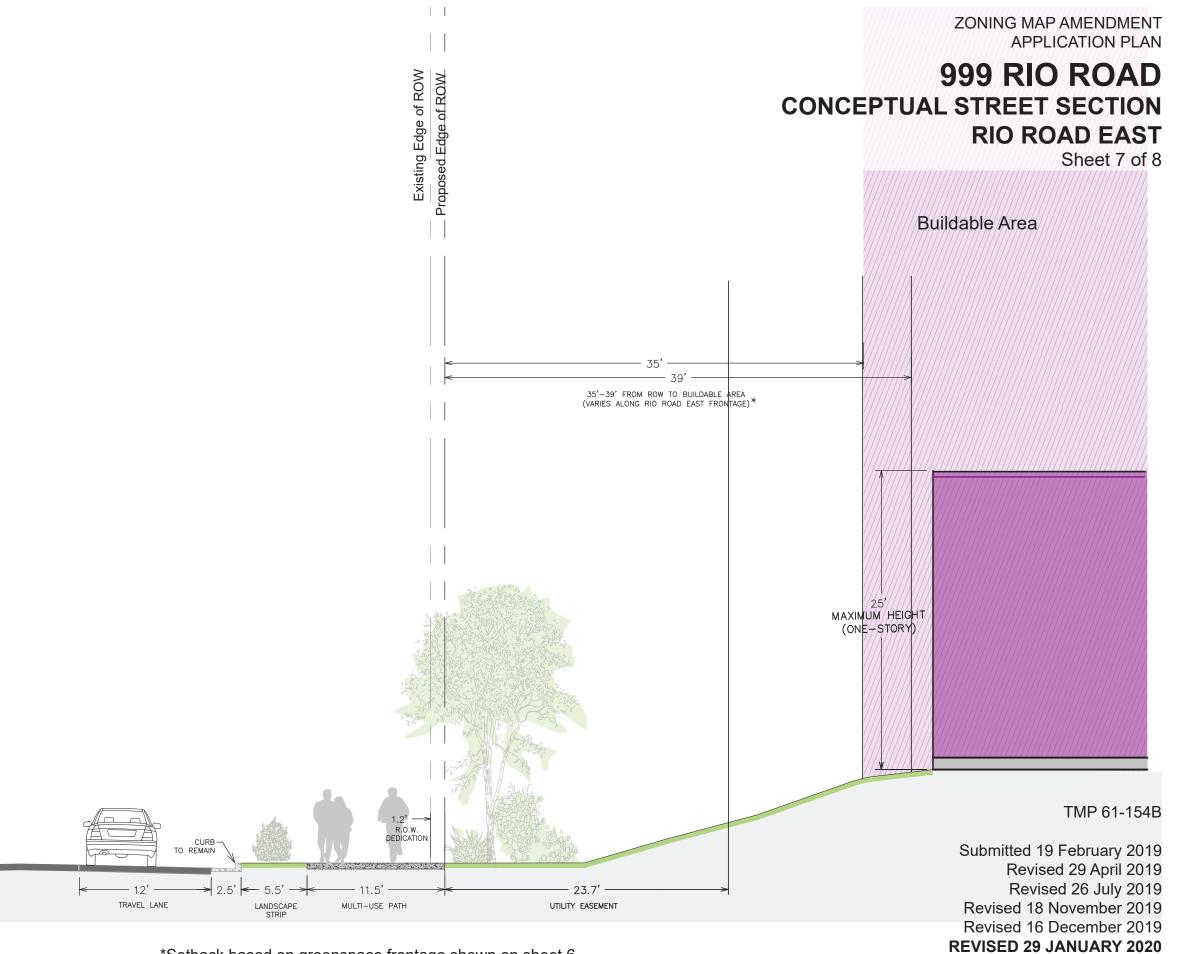


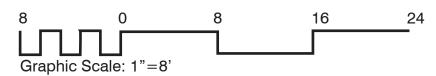




Mixed Use

Rio Road East Right-Of-Way





*Setback based on greenspace frontage shown on sheet 6.

project: 19.006

SHIMP ENGINEERING, P.C.

